

# **REGIONAL CONFERENCE 2024**

Wincol Responsive Land Governance and Disaster Resilience: Safeguarding Land Right



Assessing Urban Land Administration Capacity to Achieve 2030 Agenda for Sustainable Development in Pakistan



Muhammad Sheraz AHSAN

Salman ATIF

Christiaan LEMMEN

Ejaz HUSSAIN

Mila KOEVA

Jaap ZEVENBERGEN

Zahir ALI

Abdul WAHEED













### **REGIONAL CONFERENCE 2024**

Climate Responsive Land Governance and Disaster Resilience: Safeguarding Land Rights



#### Introduction

- British LAS under the Board of Revenue
  - Deed Registration
  - Record of Rights
- Contemporary Urban LAS under Development Authorities
  - Allotment System
  - File System

(1858-1947) (1948-1960) (1961-1999) (2000-2023)

#### **Britsh Rule**

- -Major land reforms
- -Key Legislation for LAS
- -Deed registration system
- -Fiscal nature of LAS
- -Agriculture at heart of LAS

#### Post Independence

- -Adopted British legislation
- -Ceiling on land holding
- -Manual land record
- -Hand drawn revenue maps
- -Urban legislation for Islamabad

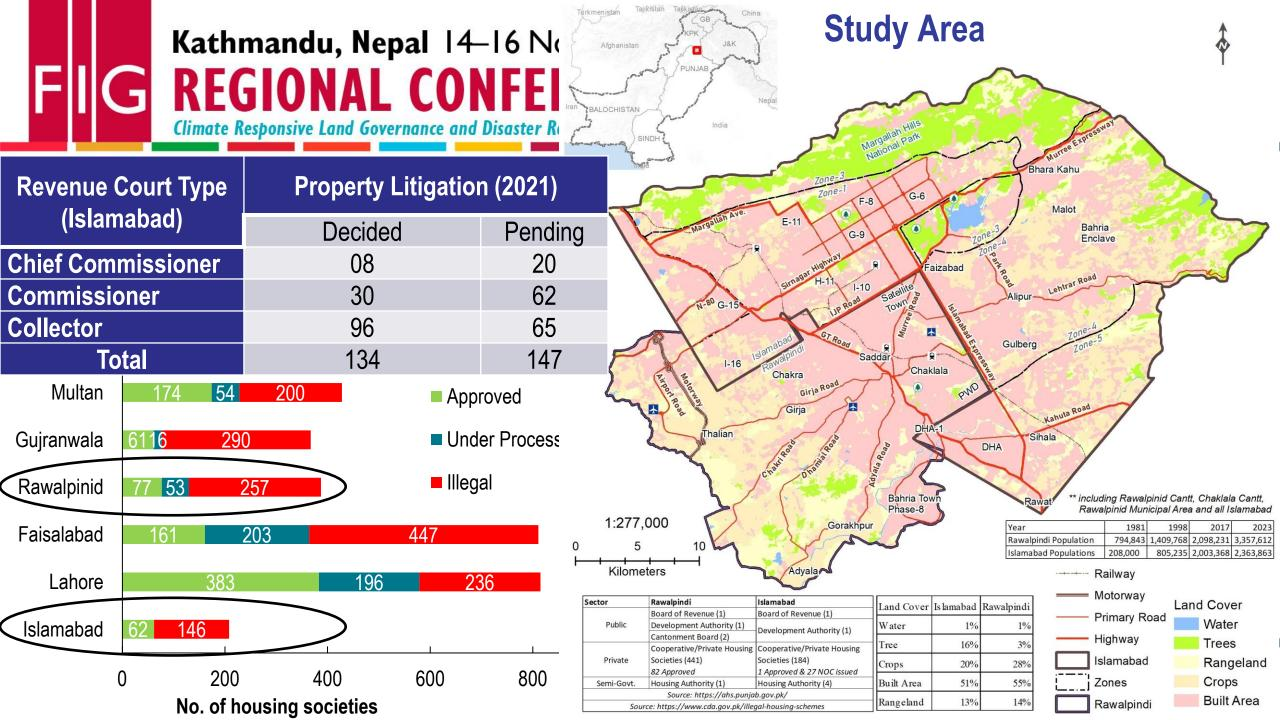
#### Setting the Scene

- -Reform for land holding size
- -LAS remain manual
- -Green revolution
- -Devleopment authorities
- -Agriculture to industrial

#### 21st Century

- -Rapid Urbanization
- -Computerization initiatives
- -Vison for Smart Cities
- -Urge for real estate development
- -Manual urban LAS

	Who		LAS Function			
	LA Organization Type	LAS Organization Name	Land Tenu re	Lan d Use	Land Value	Land Developme nt
	Public (Governmen t)	Development Authority (DA)	✓	✓	✓	✓
		Provincial Board of Revenue (BoR)	✓	×	✓	×
		Federal Board of Revenue (FBR)	×	×	✓	×
		Excise and Taxation Department (ET&D)	*	*	✓	*
		Cantonment Board (CB)	×	✓	×	<b>√</b>
	Semi- Government	Housing Authority (HA)	✓	✓	×	✓
s	Private	Cooperative House Scheme (CHS)	✓	✓	×	✓
		Private Housing Scheme (PHS)	✓	✓	×	✓





### **REGIONAL CONFERENCE 2024**

Climate Responsive Land Governance and Disaster Resilience: Safeguarding Land Rights



### **Objective**

Assess urban LAS organization's capacity to achieve Sustainable

**Development Goals (SDGs)** 





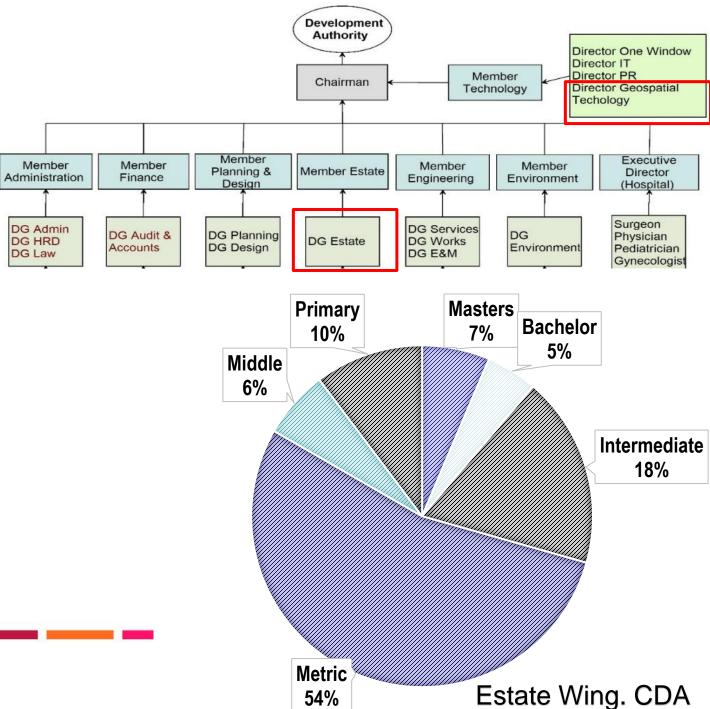






### **Capital Development Authority**

- CDA was established in 1960 for urban LAS
- All LAS function (Tenure, Value, Use & Development)
- Allotment system
- Manual LAS
- After 2023, Geospatial Technology Cell established









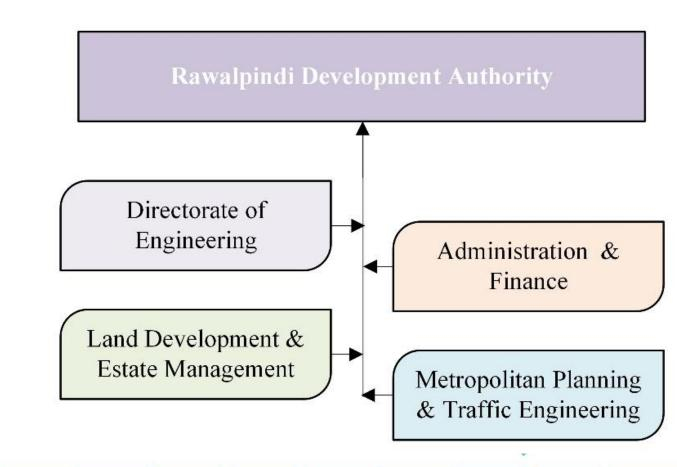
### **REGIONAL CONFERENCE 2024**

Climate Responsive Land Governance and Disaster Resilience: Safeguarding Land Rights



### **Rawalpindi Development Authority**

- RDA was established in 1989 for urban LAS
- LAS function (Tenure (limited), Use & Development)
- Allotment system
- Manual LAS







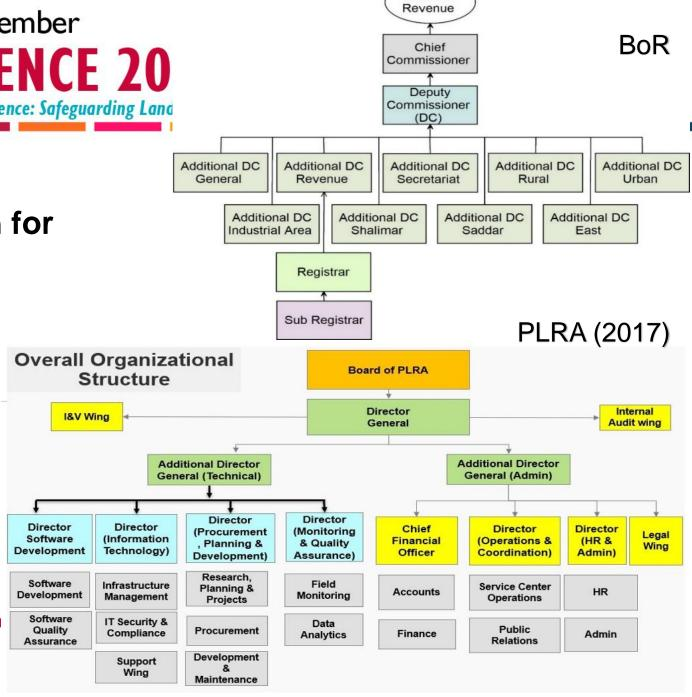


### **REGIONAL CONFERENCE 20**

Climate Responsive Land Governance and Disaster Resilience: Safeguarding Land

#### **Board of Revenue**

- BoR was established by the British for rural LAS
- LAS function (Tenue & Value)
- Deed Registration system
- Manual LAS
- After 2017, LRMIS (Attribute, Rural)
  - Punjab Land Records Authority (PLRA)
- After 2022, PULSE (in progress)



Board of







### **REGIONAL CONFERENCE 2024**

Climate Responsive Land Governance and Disaster Resilience: Safeguarding Land Rights



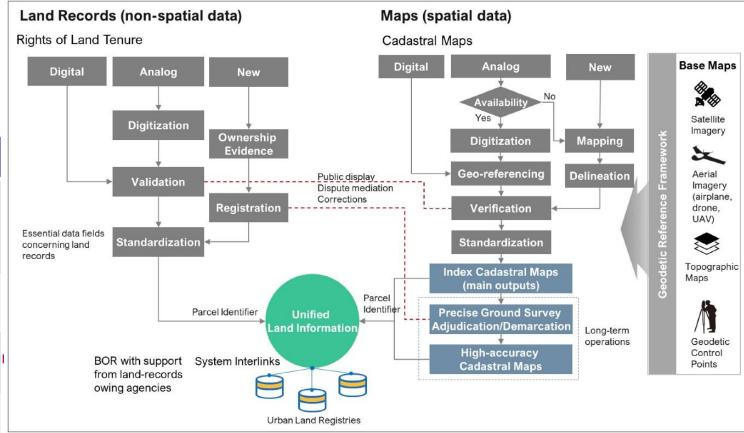
### Other LAS organization

- Private Housing Societies
- Cooperative Housing Societies
- Housing Authorities
  - Defence Housing Authority
  - Federal Govt. Employees Housing Authority

#### **LAS Capacity Assessment Survey**

	Owner-Buyer				
	Private Organizatio	Public	Semi-Govt.		
City	n	Organization	Organization		
Islamabad	21	24	17		
Rawalpin di	26	31	0		
Total	47	55	17		

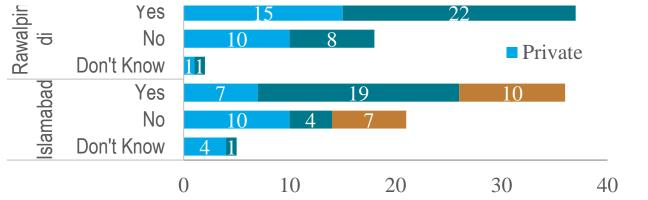
# Punjab Urban Land Systems Enhancement (PULSE) BoR/PLRA/World Bank (2023)



#### **SDG Target 1.4**

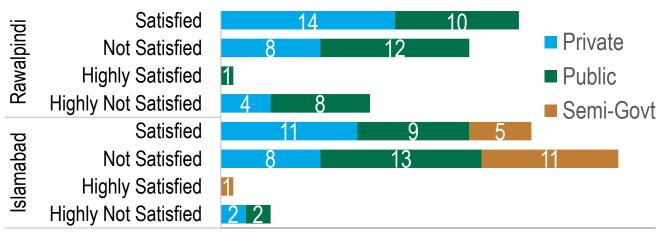
By 2030, ensure that all men and women, in particular the poor and the vulnerable, have equal rights to .., ownership and control over land and other forms of property, inheritance, natural resources, appropriate new technology..".





## Are you satisfied with the allotment process (registry) and its transfer in urban areas?

5

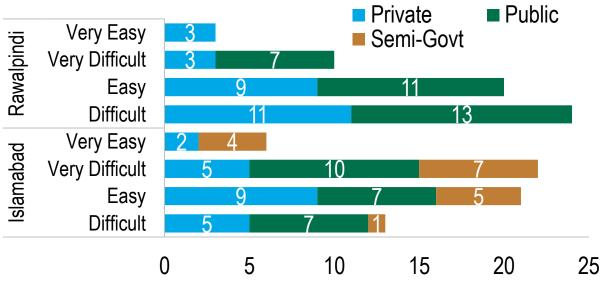


10

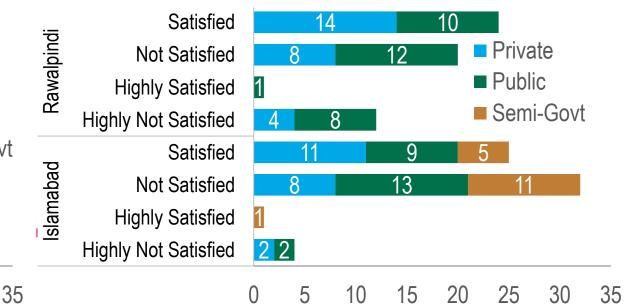
15

30

# Is it easy for a prospective buyer to verify the seller's record of urban property? (attribute and map)



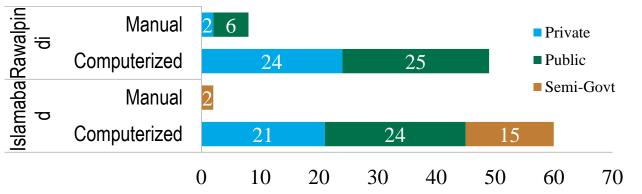
# Are you satisfied with the allotment process (registry) and its transfer in urban areas?



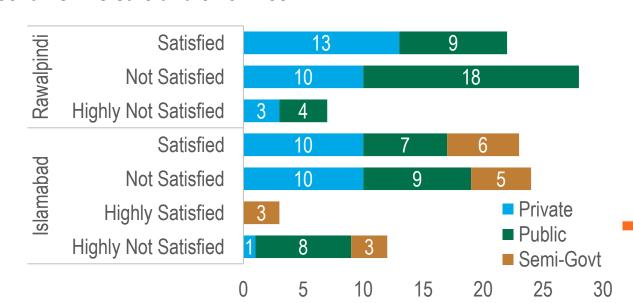
#### **SDG Target 2.3**

By 2030, double the agricultural productivity and incomes of small-scale food producers, ....through **secure and equal access to land,** other productive resources and inputs, knowledge, financial services, ...".

#### What is the preffered mechanism of property record keeping?



### Are you satisfied that the current urban property record-keeping mechanism is safe and error-free?

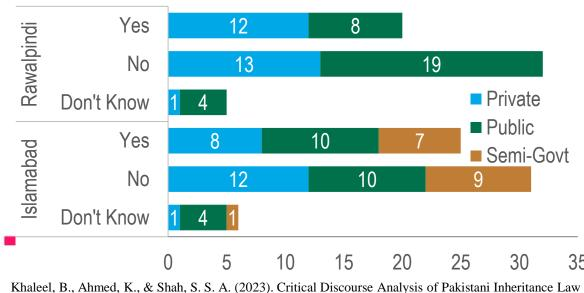


#### SDG Target 5.a

Undertake reforms to give women equal rights to economic resources, as well as access to ownership and control over land and other forms of property, financial services, inheritance and natural resources, in accordance with national laws

- Legally women are entitled to land ownership, through mandatory inheritance
- Women suffer land rights deprivations (Khaleel, 2023)
- Women' Property Rights Act 2020
- Enforcement is low

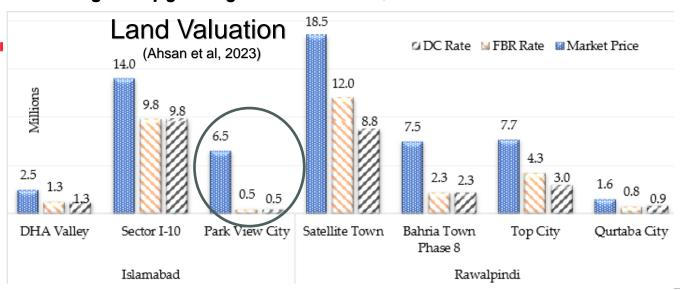
Is the information related to the laws and policies of your relevant organization available easily or online?



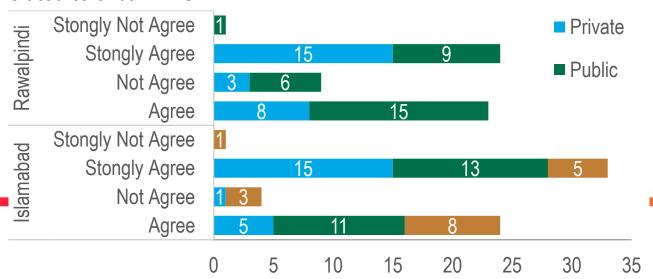
Khaleel, B., Ahmed, K., & Shah, S. S. A. (2023). Critical Discourse Analysis of Pakistani Inheritance Law and Justice System for Women. *Pakistan Social Sciences Review*, 7(3), 87-100

#### SDG Target 8.2

"Achieve higher levels of economic productivity through diversification, technological upgrading and innovation, ..."



### Do you agree that GIS and Computerization can solve the problems related to urban LAS?

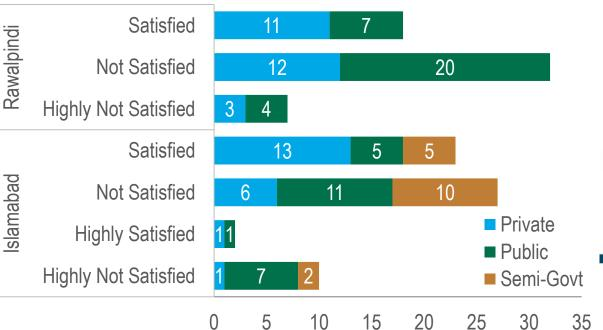


#### **SDG Target 11.1**

By 2030, ensure access for all to adequate, safe, and affordable housing and basic services and upgrade slums

- 56% urban population lives in slums
- Shortage of 10 million housing units
- Loopholes in existing LAS to locate suitable land for affordable housing

#### Are you satisfied with existing urban LASs?



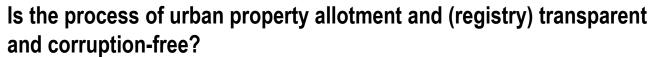
#### **SDG Target 16.5 & 16.6**

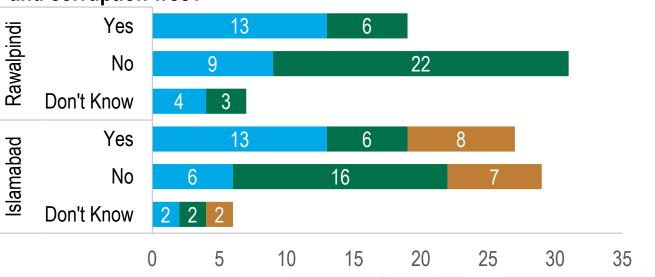
"Substantially reduce corruption and bribery in all their forms." "Develop effective, accountable and transparent institutions at all levels."

- Exploitation due to manual nature of LAS
- Compromised Govt. controlled urban LAS organization

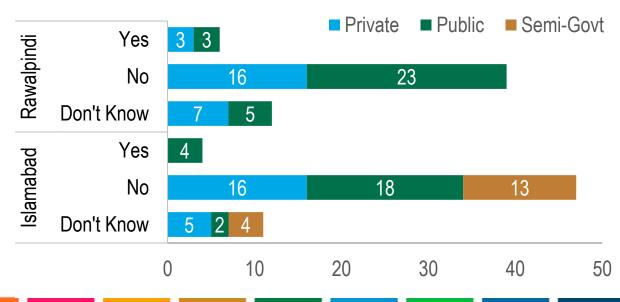
#### **SDG Target 17.1**

"Strengthen domestic resource mobilization, including through international support to developing countries, to improve domestic capacity for tax and other revenue collection."





#### Does the DC valuation rate of urban property reflect the actual market price?











### **REGIONAL CONFERENCE 2024**

Climate Responsive Land Governance and Disaster Resilience: Safeguarding Land Right



#### Conclusion

#### **Urban LAS face challenges in Pakistan**

- Lack of satisfaction to public sector LAS
- Lack of transparency & corruption
- Limited Women access to land ownership
- Non implementation of laws
- Property under valuation

Struggling to achieve the SDGs for LAS

Need to review legal, institutional and technical LAS functions

Ongoing Computerization and use of Geospatial technology

Punjab Urban Land System Enhancement (PULSE) under World Bank







