FIG REGIONAL CONFERENCE 2024 Responsive Land Governance and Disaster Resilience: Safeguarding Land Rights



Precision Agriculture in Nepal: Multiphase Evaluation of Wheat Genotypes Using Multispectral UAV Imageries

Binod Prasad Bhatta, Gorakh Nath Pandey, Mamta Kadel, Sadikshya Adhikari, Manoj Kumar Bhat, Sujan Sapkota, Shreejan Pokharel (Nepal), Shangharsha Thapa (Sweden),









Kathmandu, Nepal 14–16 November **REGIONAL CONFERENCE 2024** *Climate Responsive Land Governance and Disaster Resilience: Safeguarding Land Rights*



Table of Content

- Introduction
- Problem Statement
- Objectives
- Study Area
- Methodology
- Results
- Conclusion
- Limitations and Recommendation

ORGANISED BY FIG

CLEAN WATER NO POVERTY DECEMBING ANTIATION ULLITY DUCATION GOOD HEALTH ND WELL-BEING







• Rapid population growth and limited land resources are worsening food self-sufficiency

challenges (UNFPA, 2017; Liu et al., 2023).

- Climate change, marked by shifting rainfall patterns and extreme weather events, is reducing crop yields (Malla, 2009; Qadir et al., 2019).
- Traditional farming methods often lack real-time data, leading to inefficient resource use and yield

loss (Neupane & Baysal-Gurel, 2021), while modern technology adoption is key for better yields.





CLEAN WATER





Problem Statement

• The National Biotechnology Research Centre (NBRC) has received complaints about

distributed wheat varieties being affected by diseases like stem rust, leaf rust etc. .

• Modern technology is yet to be used for evaluating the best-performing wheat varieties

before their distribution to farmers.



nhle







Objective

ORGANISED BY

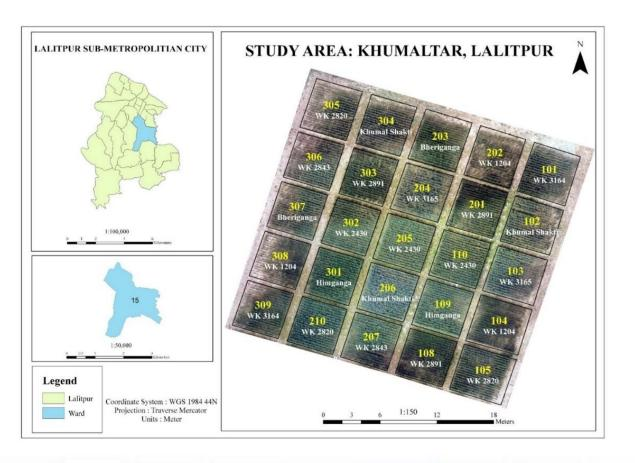
The objective of the study was:

• To identify the best-performing genotypes among ten distinct wheat varieties using UAV-derived vegetation indices, chlorophyll content measurements, plant height and grain yield data.





Study Area



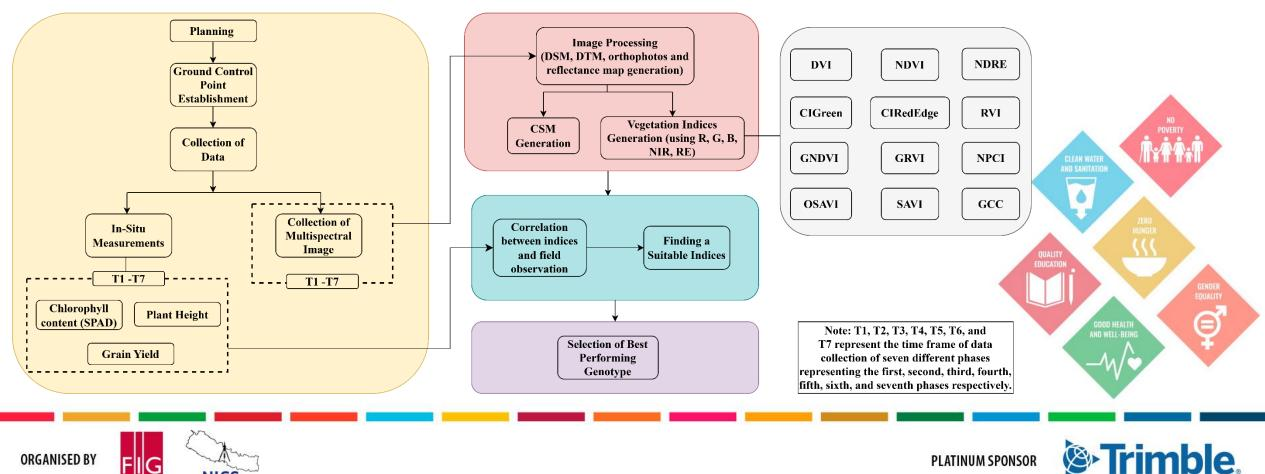




ORGANISED BY FIG



Methodology







Results

ORGANISED BY

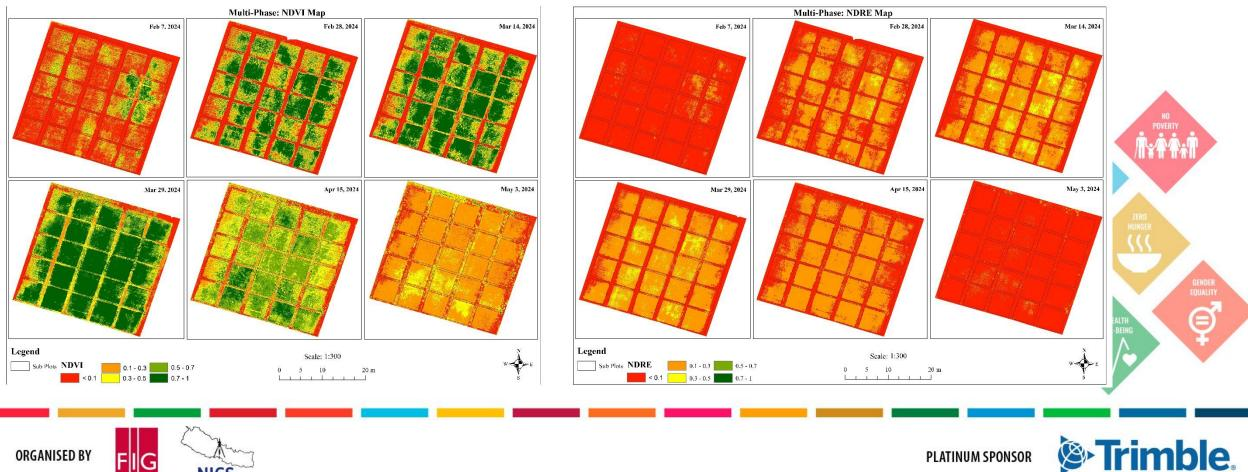
- Vegetation Indices Map (NDVI and NDRE)
- Time Series Analysis of NDVI and NDRE throughout the lifecycle of crop
- Relationship of VI's with SPAD (Chlorophyll Content)
- Relationship of NDVI and NDRE with the grain yield
- Growth Monitoring through Crop Surface Model





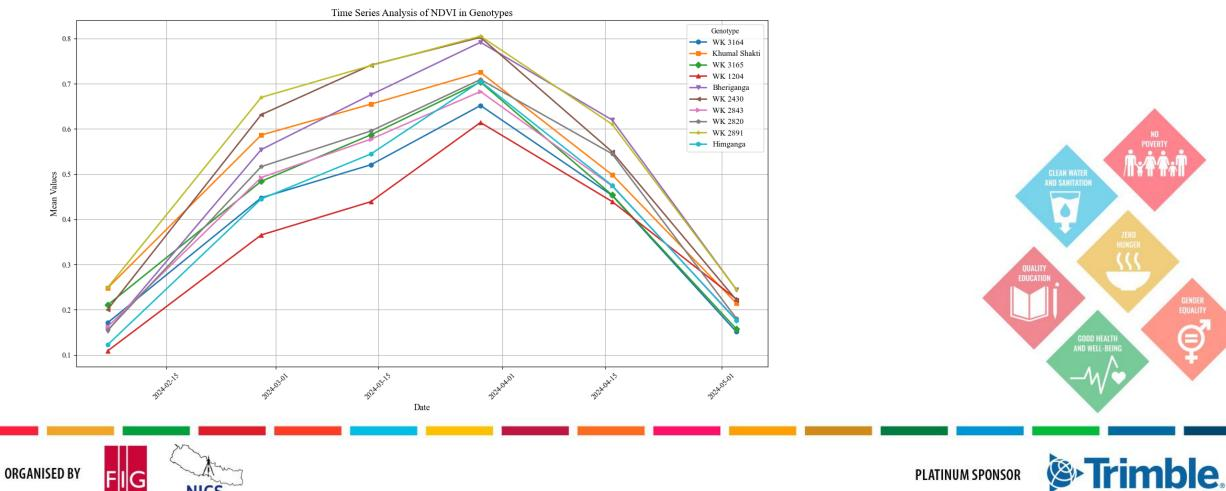


Vegetation Indices Map (NDVI and NDRE)



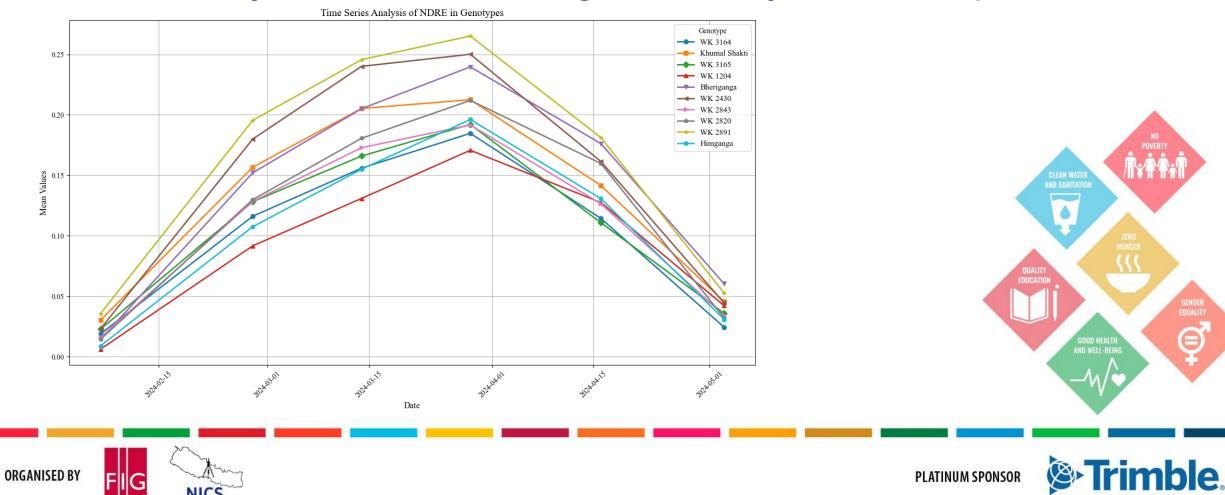


Time Series Analysis of NDVI Throuought the Lifefcycle of the crop



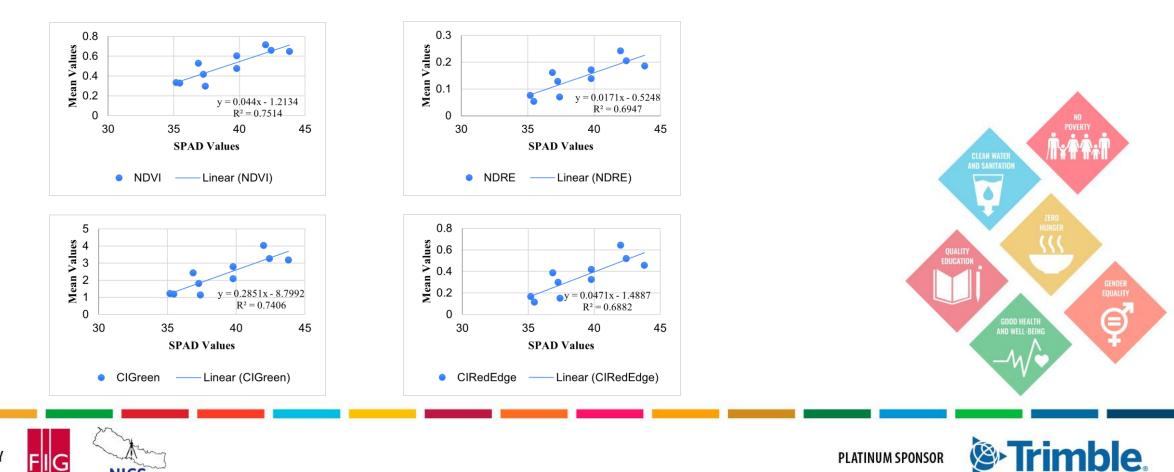


Time Series Analysis of NDRE Throuought the Lifefcycle of the crop





Relationship of VI's with SPAD (Chlorophyll Content)



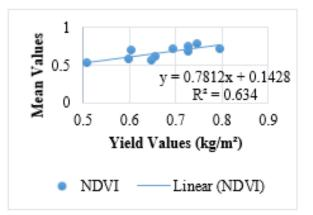
PLATINUM SPONSOR



NICS

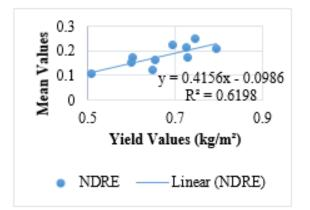


Relationship of NDVI and NDRE with Grain Yield



NICS

ORGANISED BY

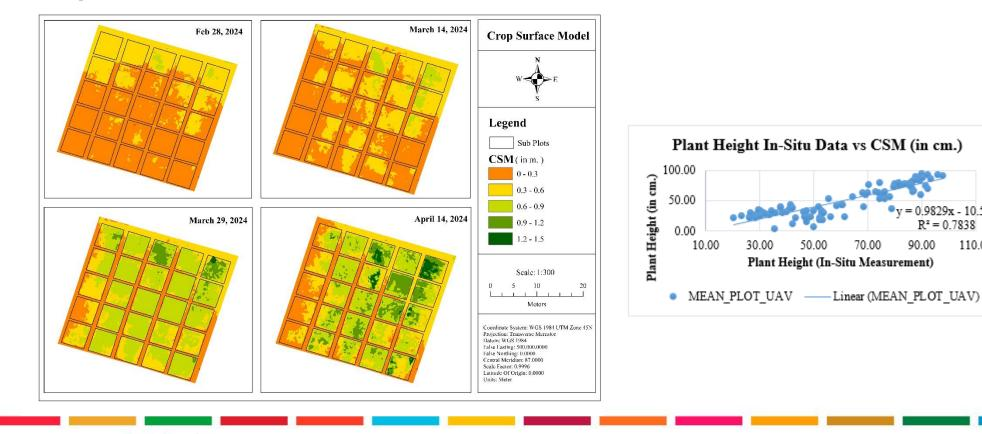








Crop Surface Model





S-Trimble.

ORGANISED BY



PLATINUM SPONSOR

90.00



Conclusion

ORGANISED BY

• Strong correlations of the vegetation indices (NDVI an NDRE) with SPAD readings and grain yields, along with strong correlation of plant height with CSM shows that Multispectral UAV imageries are a valuable tool for

monitoring crop health.

 WK 2891 and WK 2430 were best performing genotypes meanwhile Himganga and WK 1204 had the lowest performing genotypes.







G Kathmandu, Nepal 14–16 November **REGIONAL CONFERENCE 2024** *Climate Responsive Land Governance and Disaster Resilience: Safeguarding Land Rights*



Limitations and Recommendations

Limitations

- While we conducted a multi-temporal analysis, we couldn't collect data at specific intervals that align with key phenological stages of wheat.
- Data collection was often hindered by less optimal weather conditions.

Recommendations

- Strong Ensure data collection aligns with key wheat growth stages, especially early vegetative and reproductive stages.
- Schedule UAV flights on clear, calm days at noon for optimal sun angle and image quality.



Kathmandu, Nepal 14–16 November **REGIONAL CONFERENCE 2024** *Climate Responsive Land Governance and Disaster Resilience: Safeguarding Land Rights*

References

- UNFPA. (2017). Population Situation Analysis of Nepal. UNFPA, Nepal, 1-3,6. https://nepal.unfpa.org/sites/default/files/pub-pdf/Nepal Population Situation Analysis.pdf%0Ahttp://nepal.unfpa.org/sites/default/files/pub-pdf/Nepal Population Situation Analysis.pdf
- Liu, Y., Yang, Y., Zhang, C., Xiao, C., & Song, X. (2023). Does Nepal Have the Agriculture to Feed Its Population with a Sustainable Diet? Evidence from the Perspective of Human-Land Relationship. *Foods (Basel, Switzerland)*, *12*(5). <u>https://doi.org/10.3390/foods12051076</u>
- Carole, L., & Jolly and Barbara, B. T. (1993). Population and Land Use in Developing Countries. In Population and Land Use in Developing Countries. <u>https://doi.org/10.17226/2211</u>
- Neupane, K., & Baysal-Gurel, F. (2021). Automatic Identification and Monitoring of Plant Diseases Using Unmanned Aerial Vehicles: A Review. Remote Sensing, 13(19). <u>https://doi.org/10.3390/rs13193841</u>







THANK YOU!



Trimble.



